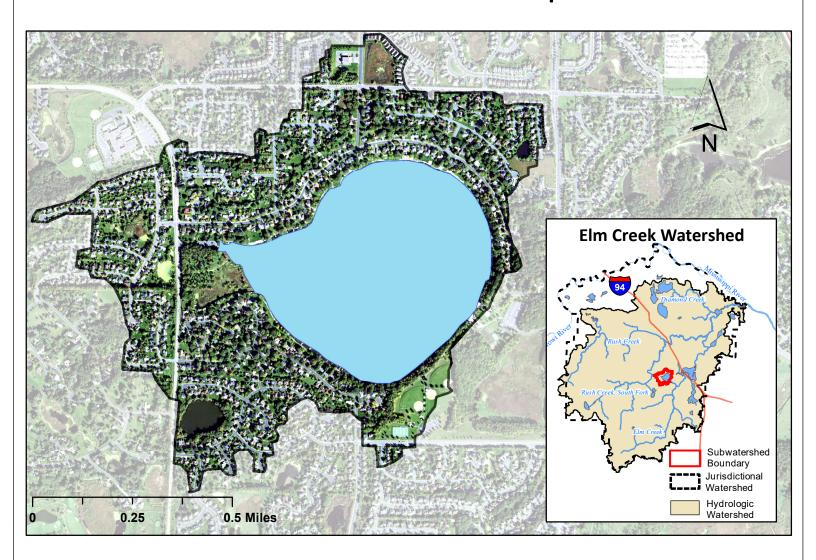
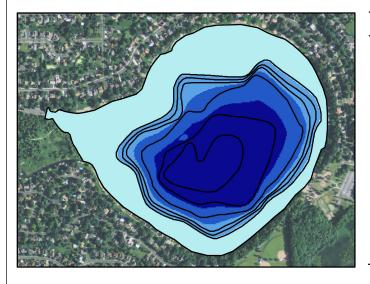
Weaver Lake Watershed Map



Weaver Lake Bathymetry

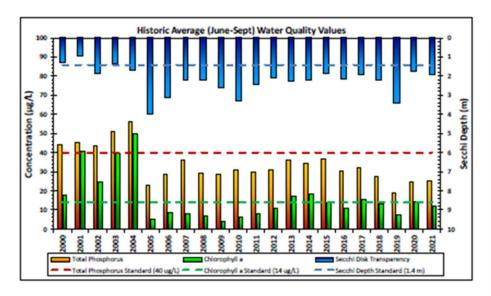


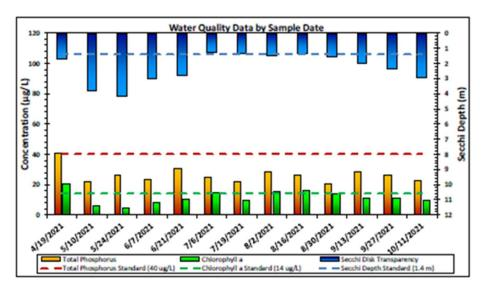
Lake and Watershed Characteristics

DNR#	27011700
Watershed Area	187 Acres
Lake Area	150 Acres
Percent Littoral Area	47%
Average Depth	21.1 ft.
Maximum Depth	52 ft.
Watershed:Lake Ratio	1.3:1
Impairment	None
Classification	Deep Lake

Water Resource Department Map Created: 11/24/2017 Revised Date: 12/4/2017









Weaver Lake Water Quality Report Card				
Year	TP	Chl-a	Secchi	Avg Grade
1997	В	Α	С	В
1998	С	В	C	C+
1999	C	С	С	С
2000	С	В	С	C+
2001	C	С	D	C-
2002	С	С	С	С
2003	С	С	C	С
2004	С	D	С	C-
2005	В	Α	Α	A-
2006	В	Α	Α	A-
2007	С	Α	В	В
2008	В	Α	В	B+
2009	В	Α	В	B+
2010	В	Α	Α	A-
2011	В	Α	В	B+
2012	В	В	C	B-
2013	С	В	В	B-
2014	С	В	В	B-
2015	С	В	С	C+
2016	В	В	С	B-
2017	С	В	С	C+
2018	В	В	В	В
2019	Α	Α	Α	Α
2020	В	В	C	B-
2021	В	В	С	B-
MPCA Standard	С	В	С	C+

Met Council Grading System for Lake Water Quality



Division of Water Resources November 2021